

We delayed introduction of the J-Mate to January 2019 to replace the vials with built in accurate electronic inclinometer to level and continuously monitor and correct.



a

TRIUMPH-3

All the features of the TRIUMPH-1M, a new TRIUMPH chip, in a solid magnesium alloy metal box.



The TRIUMPH-3 receiver can operate as a receiver for post-processing, as a Continuously Operating Reference Station (CORS) or portable base station for Real-time Kinematic (RTK) applications, and as a scientific station collecting information for individual studies, such as ionosphere monitoring and the like.

In one word, it includes everything you need to perform the highly efficient job.

- Wi-Fi 5 GHz and 2.4GHz (802.11 a, b, g, n, d, e, i)
- Dual-mode Bluetooth and Bluetooth LE
- Full-duplex 10BASE-T/100Base-TX Ethernet port
- High Speed USB 2.0 Host (480 Mbps)
- High Speed USB 2.0 Device (480 Mbps)
- High Capacity microSD Card (microSDHC) up to 128GB Class 10;



Ideal as a base station

LIVE at www.javad.com



G'day, Mate!

Redefining Total Stations and GNSS workflow.

The "Total Solution"

From the company who brought you the best GNSS receiver on the planet, our latest innovation will allow you to break away from decades-old methods of measurement and positioning. Why employ a workflow designed for yesterday's gear?

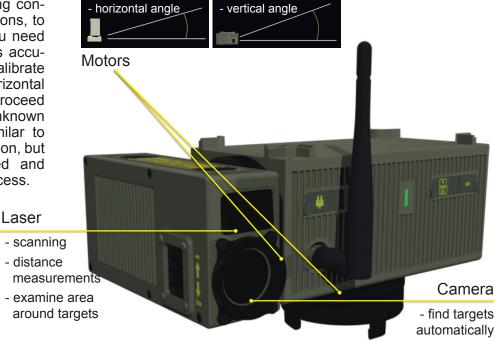
This is J-Mate

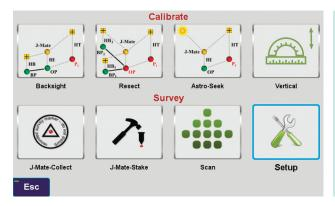
J-Mate features a **camera** that can also find targets automatically, and a **laser module** for accurate distance measurements. It scans and examines the area around the intended target to ensure reliable identification. Two **precision encoders** measure vertical and horizontal angles to the target. Built-in **precision electronic inclinometer to level and monitor and correct continuously.**



Take control with J-Mate + TRIUMPH-LS

Similar to using conventional total stations, to use the J-Mate you need first to establish its accurate position and calibrate its vertical and horizontal encoders. Then proceed to shoot the unknown points. This is similar to using any total station, but we have improved and automated the process.





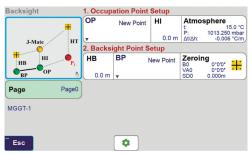
With J-Mate you can establish your occupied position via three different ways: 1) Backsight; 2) Resection; or 3) our new Astro-Seek (more of that later).

When you click the Setup icon of the J-Mate screen you get access to parameters that tunes J-Mate to your desire.

After the J-Mate is calibrated, you can proceed with your work as normal via the Collect or Stake icon.

Backsight icon

If GNSS signals are available at the job site, click the J-Mate Backsight icon.








This screen appears which guides you to determine the accurate positions of the Occupation Point and the Backsight Point, to establish an azimuth and calibrate the J-Mate angular encoders.

Resect icon

If GNSS signals are not available at the Occupation Point, click the "J-Mate-Resect" icon








Shoot two or more known points to establish an accurate position and calibrate the encoders. Then continue to shoot the unknown points.

Astro-Seek icon



And now our new feature!



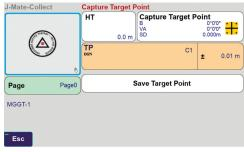


We have added a new innovative

feature to the J-Mate that it can automatically calibrate itself via its automatic Sun or other astronomical objects-Seeking feature.

J-Mate-Collect

After calibration is performed, click the J-Mate-Collect icon to shoot the unknown points.



J-Mate-Stake

Click the J-Mate-Stake icon to use for stakeout.



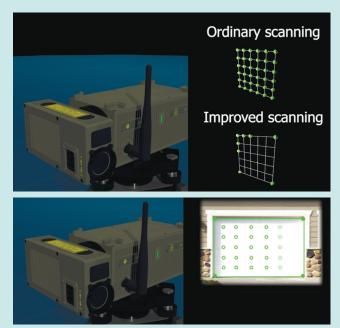
The functions and features of the J-Mate stakeout are very similar to our conventional GNSS stakeout: RTK solutions quide you to the stake

points. But with the J-Mate the camera follows the TRIUMPH-LS and then the encoders and laser measurements (shown on screenshots) provide guidance to the stakeout features. This is similar to Visual Stakeout and other useful and innovative features of our TRIUMPH-LS GNSS RTK stakeout.

3

Smart laser scanner

J-Mate is also a cameraaided, smart laser scanner. The camera identifies redundant points that do not need to be scanned, but instead can be copied or interpolated from other readings without loss of information. That is, if the camera identifies a completely uniform flat area, it only scans the four corners of that area and interpolates in between. This feature can increase the effective speed of the scanner to much higher than its native 10-points-per-second speed.



The scanning feature can also be used to find items like wires and poles and "closest-in-view" items and shoot them automatically.

Seize the day with J-Mate + TRIUMPH-LS



So we have a "Total GNSS" with a "Robotic Total Station" and a "Smart Laser Scanner". We call it our "Total Solution" and it can be operated by one person to perform jobs.

TRIUMPH-1M

Based on our new 864 channel chip, equipped with the internal 4G/LTE/3G card, easy accessible microSD and microSIM cards, includes "Lift & Tilt" technology.



TRIUMPH-1M



864 channel chip, equipped with the internal 4G/LTE/3G card, easy accessible microSD and microSIM cards, includes "Lift & Tilt" technology.

TRIUMPH-2



with RTK \$4,990

Total 216 channels: all-in-view (GPS L1/L2, GLONASS L1/L2, SBAS L1) integrated receiver.

The one and the only Digital Radio Transceiver in the world!

Unique adaptive digital signal processing, which has benefits: the full UHF frequency range and all channel bandwidths worldwide • the best sensitivity, dynamic range, and the highest radio link data throughput • embedded interference scanner and analyzer • compatibility with another protocols. Cable free Bluetooth connectivity with GNSS receivers and Internet RTN/VRS access via embedded LAN, Wi-Fi, and 3.5G

And all this with competitive prices!

HPT435BT/HPT135BT/HPT225BT*



35 W UHF/VHF Transceiver

HPT404BT/HPT104BT/HPT204BT*



4 W UHF/VHF Transceiver

HPT401BT/HPT101BT/HPT201BT*



1 W UHF/VHF with internal battery

L-Band/Beacon*




Receivers for multiple applications

JLink LTE BAT*



Web-interface Wi-Fi, Ethernet, 4G/LTE, UHF/VHF/FH915, internal battery

OEM Solutions



902-928, 360-470, 225-255, 138-174 MHz

*Power, data cables and antenna are included.

